

Ashton Coal

Monthly attended noise monitoring - September 2022

Prepared for Ashton Coal Operations Pty Ltd

October 2022

Ashton Coal

Monthly attended noise monitoring - September 2022

Ashton Coal Operations Pty Ltd

E211129 RP#9

October 2022

Version	Date	Prepared by	Approved by	Comments
1	21 October 2022	Harry Flick / Lucas Adamson	Najah Ishac	

Approved by

Vijab trac

Najah Ishac Director 21 October 2022

Level 3 175 Scott Street Newcastle NSW 2300

This report has been prepared in accordance with the brief provided by Ashton Coal Operations Pty Ltd and has relied upon the information collected at the time and under the conditions specified in the report. All findings, conclusions or recommendations contained in the report are based on the aforementioned circumstances. The report is for the use of Ashton Coal Operations Pty Ltd and no responsibility will be taken for its use by other parties. Ashton Coal Operations Pty Ltd may, at its discretion, use the report to inform regulators and the public.

© Reproduction of this report for educational or other non-commercial purposes is authorised without prior written permission from EMM provided the source is fully acknowledged. Reproduction of this report for resale or other commercial purposes is prohibited without EMM's prior written permission.

TABLE OF CONTENTS

1	Introd	duction	1
2	Gloss	ary of acoustic terms	2
3	Noise	limits	4
	3.1	Operational and sleep disturbance noise limits	4
	3.2	Cumulative noise criteria	5
	3.3	Modifying factors	5
4	Asses	sment methodology	6
	4.1	Attended noise monitoring	6
	4.2	Instrumentation	6
	4.3	Attended noise monitoring exceedance procedure	7
	4.4	Determination of stability category	7
5	Revie	w of data and discussion	10
	5.1	Summary	10
	5.2	N2 - Camberwell Village (west)	12
	5.3	N3 - Camberwell Village (north-east)	13
	5.4	N4 - South of New England Highway	14
6	Concl	usion	15
Ref	erence	25	16

Appendices

Appendix A	Project approval extract	A.1
Appendix B	EPL extract	B.1
Appendix C	Calibration certificates	C.1

Tables

Table 2.1	Glossary of acoustic terms	2
Table 2.2	Perceived change in noise	3
Table 3.1	Noise impact assessment criteria	4
Table 4.1	Attended noise monitoring locations	6
Table 4.2	Stability categories and temperature lapse rates	8
Table 5.1	Ashton Coal attended noise monitoring results –September 2022	11

Figures

Figure 2.1	Common noise levels	3
Figure 4.1	Noise monitoring locations and Ashton colliery boundary	9
Figure 5.1	N2 total measured one-third octave band frequencies	12
Figure 5.2	N3 total measured one-third octave band frequencies	13
Figure 5.3	N4 total measured one-third octave band frequencies	14

1 Introduction

EMM Consulting Pty Limited (EMM) was engaged to complete monthly attended noise surveys on behalf of Ashton Coal Operations Pty Ltd (Ashton Coal).

The monitoring purpose was to address requirements of the approved Ashton Coal Noise Management Plan (NMP), prepared to satisfy the requirements of Development Consent DA 309-11-2001-I (DC) and Environment Protection License (EPL) 11879.

This report presents the results and findings of attended noise monitoring conducted on 20 September 2022.

The following material was referenced as part of this assessment:

- Department of Planning and Environment (DPE), Development Consent 309-11-2001-I, as modified on 6 July 2022 (current as of 20 September 2022);
- Environment Protection Authority (EPA), Environment Protection Licence 11879, as varied on 3 February 2020 (current as of 20 September 2022);
- Ashton Coal Project Noise Management Plan (NMP), approved by DPE on 23 September 2020 (current as of 20 September 2022);
- NSW EPA, Industrial Noise Policy (INP), 2000;
- NSW EPA, Industrial Noise Policy Application notes, 2017; and
- NSW EPA, Noise Policy for Industry (NPfl), 2017.

2 Glossary of acoustic terms

Several technical terms are discussed in this report. These are explained in Table 2.1.

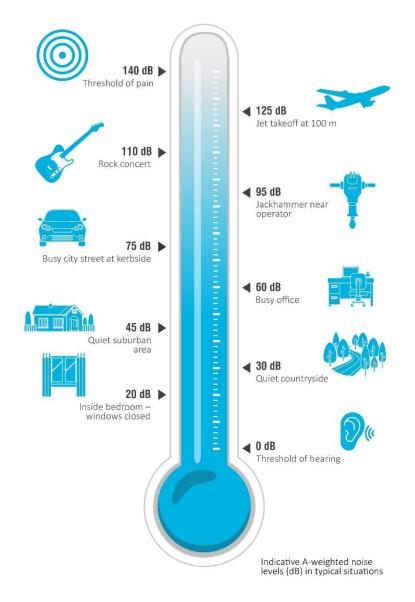
Table 2.1Glossary of acoustic terms

Term	Description
dB	Noise is measured in units called decibels (dB). There are several scales for describing noise, the most common being the 'A-weighted' scale. This attempts to closely approximate the frequency response of the human ear.
L _{A1}	The 'A-weighted' noise level which is exceeded 1% of the time.
L _{A1,1} minute	The 'A-weighted' noise level exceeded for 1% of the specified time period of 1 minute.
L _{A10}	The 'A-weighted' noise level which is exceeded 10% of the time. It is approximately equivalent to the average of maximum noise level.
L _{A90}	Commonly referred to as the background noise level. The 'A-weighted' noise level exceeded 90% of the time.
L _{Aeq}	The energy average noise from a source. This is the equivalent continuous 'A-weighted' sound pressure level over a given period. The L _{Aeq,15 minute} descriptor refers to an L _{Aeq} noise level measured over a 15-minute period.
L _{Amin}	The minimum 'A-weighted' noise level received during a measuring interval.
L _{Amax}	The maximum root mean squared 'A-weighted' sound pressure level (or maximum noise level) received during a measuring interval.
L _{Ceq}	The equivalent continuous 'C-weighted' sound pressure level over a given period. The $L_{Ceq,15 minute}$ descriptor refers to an L_{Ceq} noise level measured over a 15 minute period. C-weighting can be used to measure low frequency noise.
Day period	Monday – Saturday: 7 am to 6 pm, on Sundays and Public Holidays: 8 am to 6 pm.
Evening period	Monday – Saturday: 6 pm to 10 pm, on Sundays and Public Holidays: 6 pm to 10 pm.
Night period	Monday – Saturday: 10 pm to 7 am, on Sundays and Public Holidays: 10 pm to 8 am.
Temperature inversion	A meteorological condition where the atmospheric temperature increases with altitude.

It is useful to have an appreciation of decibels (dB), the unit of noise measurement. Table 2.2 gives an indication as to how an average person perceives changes in noise levels. Examples of common noise levels are provided in Figure 2.1.

Table 2.2Perceived change in noise

Change in sound pressure level (dB)	Perceived change in noise in surrounding environment
up to 2	not perceptible
3	just perceptible
5	noticeable difference
10	twice (or half) as loud
15	large change
20	four times (or quarter) as loud





3 Noise limits

3.1 Operational and sleep disturbance noise limits

Ashton Coal noise limits are provided in Table 1, Condition 2 of Appendix 6 of the DC and Condition L4.1 of the EPL. Extracts of the relevant sections of the DC and EPL pertaining to noise are provided in Appendix A and B, respectively. The approved NMP adopts three attended noise monitoring locations that are representative of residences outlined in the DC. The noise monitoring locations and relevant criteria are summarised in Table 3.1.

Monitoring location	Day L _{Aeq,15 minute} , dB	Evening L _{Aeq,15 minute} , dB	Night L _{Aeq,15 minute} , dB	Night L _{A1,1 minute} , dB
N2	38	38	36	46
N3	38	38	36	46
N4	38	38	36	46

Table 3.1 Noise impact assessment criteria

The DC and the EPL specify the following meteorological conditions under which noise limits do not apply:

- during periods of rain or hail;
- average wind speed at microphone height exceeds 5 metres per second (m/s);
- wind speeds greater than 3 m/s at 10 metres above ground level; and
- temperature inversion conditions greater than 3°C/100m.

For this assessment, the recorded L_{Amax} has been used as a conservative estimate of the $L_{A1,1 \text{ minute}}$. The INP application notes state that the EPA accepts sleep disturbance analysis based on either the $L_{A1,1 \text{ minute}}$ or L_{Amax} metrics (EPA 2013), with use of L_{Amax} resulting in a more conservative assessment.

The DC and EPL state that modification factor corrections in the application notes to the INP (2017) shall be applied to the measured mine noise levels where applicable. The application notes to the INP state that Fact Sheet C of the NPfI (EPA 2017) now applies regarding the application of modifying factor corrections.

3.2 Cumulative noise criteria

Ashton Coal cumulative noise limits are provided in Condition 5 and Condition 6 of Schedule 3 of the DC. An extract of the conditions relevant to cumulative noise criteria is provided here.

5. The Applicant must implement all reasonable and feasible measures to ensure that the noise generated by the Ashton Mine Complex combined with the noise generated by other mines in the vicinity does not exceed the criteria in Table 4 at any residence on any privately-owned land or on more than 25 per cent of any privately-owned land (except for the noise affected residential receivers in Table 1).

Location	Day	Evening	Night
Camberwell Village	55	45	40
All other privately-owned land	50	45	40

Table 4: Cumulative Noise Criteria dB(A) LAeq (period)

Cumulative noise is to be measured in accordance with the relevant requirements of the NSW Industrial Noise Policy. Appendix 8 sets out the requirements for evaluating compliance with these criteria.

6. If the cumulative noise generated by the Ashton Mine Complex combined with the noise generated by other coal mines in the vicinity exceeds the criteria in Table 5 at any residence on privately-owned land or more than 25 per cent of any privately-owned land (except for the noise-affected residential receivers ion Table 1), then upon receiving a written request from the landowner, the Applicant must, together with the relevant mines, acquire the land on as equitable basis as possible, in accordance with the procedures in conditions 7 and 8 of schedule 4.

Table 5: Cumulative Noise Acquisition Criteria dB(A) LAeq (period)

Location	Day	Evening	Night
Camberwell Village	60	50	45
All other privately-owned land	55	50	45

Cumulative noise is to be measured in accordance with the relevant requirements of the NSW Industrial Noise Policy. Appendix 8 sets out the requirements for evaluating compliance with these criteria.

3.3 Modifying factors

The EPA 'Noise Policy for Industry' (NPfI, 2017) was approved for use in NSW in October 2017. For assessment of modifying factors, the NPfI immediately superseded the 'Industrial Noise Policy' (INP, 2000), as outlined in the EPA document 'Implementation and transitional arrangements for the Noise Policy for Industry' (2017). Assessment and reporting of modifying factors has been undertaken in accordance with Fact Sheet C of the NPfI.

4 Assessment methodology

4.1 Attended noise monitoring

To quantify noise emissions from Ashton Coal, 15-minute attended noise monitoring surveys were completed at representative locations as per the approved NMP. Noise monitoring locations and their coordinates are listed in Table 4.1 and are shown in Figure 4.1.

Table 4.1 Attended noise monitoring locations

Monitoring location	Description	MGA56	
		Easting	Northing
N2	Camberwell Village (west)	320297	6405670
N3	Camberwell Village (north-east)	320554	6405839
N4	South of New England Highway	319776	6404101

Attended noise monitoring is scheduled to be "unannounced" and, to EMM's knowledge, Ashton Coal were not aware of the monitoring prior to its commencing. Noise monitoring is avoided during any scheduled downtime or major maintenance. Information provided by Ashton Coal after completion of the noise monitoring confirmed that regular operations were occurring during the monitoring period.

Where possible throughout each survey, the operator has quantified the contribution of each significant noise source. This was done by matching audible sounds with the response of the analyser (where applicable) and/or via post-analysis of data (eg low pass filtering).

4.2 Instrumentation

A Brüel & Kjær 2250 Type 1 sound analyser (s/n 2759405) was used to conduct 15-minute attended measurements and record 1/3 octave frequency and statistical noise indices. The sound analyser was calibrated before and on completion of the survey using a Svantek SV-36 calibrator (s/n 86311). Instrumentation calibration certificates are provided in Appendix C.

4.3 Attended noise monitoring exceedance procedure

Ashton Coal has developed an attended monitoring exceedance procedure that is to be implemented if measurements show Ashton Coal noise emissions are above any relevant criterion. This response plan is implemented if site noise levels are determined to be above a relevant criterion which was applicable due to suitable meteorological conditions. The following noise management initiatives are implemented:

- Consultant will record the reading and advise Ashton Coal of the exceedance. Ashton Coal will implement remedial action as required.
- A follow up measurement is to be conducted (within 75 minutes after the first measurement and no earlier than 10 pm).
- If the follow up measurement indicates that site noise levels are above a relevant criterion and that noise limits are applicable, the consultant will record the result, note the site has failed and is deemed a 'noise affected night' at that location and move on to the next monitoring location. An additional monitoring test should be scheduled to be undertaken at the same location within one week.
- If the follow up measurement indicates that site noise levels are below relevant noise criteria and that noise limits are applicable, the consultant will record the result, note the site has passed and move on to the next monitoring location. An additional monitoring test should be scheduled to be undertaken at the same location within one week.

4.4 Determination of stability category

As per Condition L4.4, this assessment determined the stability categories throughout the attended monitoring period using the direct measurement method as per Fact Sheet D of the Noise Policy for Industry (2017).

The temperature lapse rate between the two weather stations (M1 - Sentinex Unit 40 located in Camberwell Village and M2 - Ashton Coal 'repeater' meteorological station located in the north-eastern open cut (NEOC) area) was calculated using the following formula:

Temperature lapse rate =
$$(\Delta T) \times (100/(\Delta H))$$

Where:

- ΔT = temperature measured at M2 (at 10 metres above ground level) minus temperature measured at M1 (at 10 metres above ground level); and
- $\Delta H =$ the vertical height difference between M2 and M1 (equal to 73 metres).

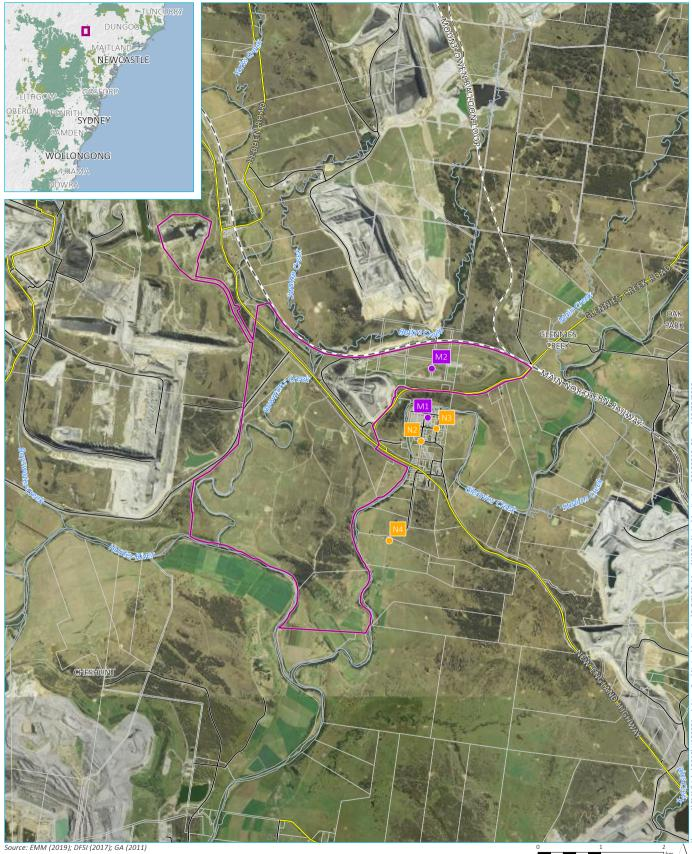
Table D2 of the NPfI (EPA 2017) is reproduced in Table 4.2 and presents the stability categories and associated ranges in temperature lapse rates.

Stability category	Temperature lapse rate (ΔT) (°C/100 m)
A	ΔT < -1.9
В	$-1.9 \le \Delta T < -1.7$
С	-1.7 ≤ ΔT < -1.5
D	$-1.5 \le \Delta T < -0.5$
E	-0.5 ≤ ΔT < 1.5
F	$1.5 \leq \Delta T < 4.0$
G	$\Delta T \ge 4.0$

Table 4.2 Stability categories and temperature lapse rates

Source: NPfl (EPA 2017).

Other meteorological data, such as wind speed, has been sourced directly from meteorological station M2 since it is more representative of the weather conditions nearer to the Ashton Coal noise sources.



KEY

- Site boundary
- Noise monitoring location
- Meteorological station
- – Rail line
 Main road
- ---- Local road
- Watercourse/drainage line
- Cadastral boundary

GDA 1994 MGA Zone 56 N

Noise monitoring locations and Ashton colliery boundary

Ashton Coal Monthly attended noise monitoring Figure 4.1



5 Review of data and discussion

5.1 Summary

Results of attended noise measurements are summarised in Table 5.1. Ashton Coal contribution and total mine noise were determined for each survey using in-field observations and post-analysis of data as required (eg removing higher frequencies that are not mine related). Attended monitoring was completed on 20 September 2022. Noise from Ashton Coal operations was inaudible during all three measurements.

Meteorological data for the monitoring period was sourced from Ashton Coal's two weather stations (M1 and M2) to determine applicability of criteria in accordance with the DC and EPL. Noise limits were found to be applicable during all three measurements.

All measurements were evaluated for potential modifying factors in accordance with the NPfI. Specific methodology for assessment of each modifying factor is outlined in Fact Sheet C of the NPfI.

Given that Ashton Coal was not audible during any of the three measurements, LFN modifying factors were not applied to site noise levels at any of the locations. Notwithstanding the preceding, it is noted that total measured noise levels did not exceed the relevant LFN thresholds during any of the three measurements. Therefore, in accordance with the NPfI, LFN modifying factors were not applied to estimated cumulative noise levels at any of the locations. Ashton Coal noise contributions and cumulative mine noise contributions were below (ie complied with) the relevant noise limits at all monitoring locations.

Table 5.1 Ashton Coal attended noise monitoring results –September 2022

-		э			Total r	ioise leve	els, dB			Site con	tributio	ns, dB	Noise li	mits, dB	Meteorological	Exceedance	Comments
Location	Date	Start time	L _{Amin}	L _{A90}	L _{Aeq}	L _{A10}	L _{A1}	L _{Amax}	L _{Ceq}	Mod. factor ¹	L _{Aeq}	L _{Amax} ²	L _{Aeq}	L _{Amax} ²	 conditions³ limits apply (Y/N) 	dB	
N2	20/9	22:44	34	36	49	52	60	66	57	Nil	IA	ΙΑ	36	46	2.2 m/s @ 152° E class stability 1.0°C/100m VTG Y	Nil	Ashton Coal mine inaudible. Other mines in the vicinity $(32 \text{ dB }_{\text{Aeq},15 \text{ minute}})$, traffic on the New England Highway, insects and frogs consistently audible. Trains on the main line (unrelated to Ashton) and birds frequently audible. Noise from livestock occasionally audible.
N3	20/9	23:02	34	36	41	43	47	56	54	Nil	IA	ΙΑ	36	46	2.6 m/s @ 140° E class stability 1.1°C/100m VTG Y	Nil	Ashton Coal mine inaudible. Other mines in the vicinity $(33 \text{ dB } L_{Aeq,15 \text{ minute}})$, insects, frogs, and traffic on the New England Highway consistently audible. A brief noise from residences was audible.
N4	20/9	23:23	32	34	41	45	48	58	57	Nil	IA	ΙΑ	36	46	2.1 m/s @ 134° E class stability 1.5°C/100m VTG Y	Nil	Ashton Coal mine inaudible. Other mines in the vicinity $(32 \text{ dB } L_{Aeq,15 \text{ minute}})$, insects and frogs consistently audible. Traffic on the New England Highway and trains on the main line frequently audible, Noise from livestock occasionally audible

Notes: 1. Modifying factor correction for low frequency, tonal or intermittent noise in accordance with Fact Sheet C of the NPfl).

2. For assessment purposes the L_{Amax} and the $L_{A1,1 minute}$ are interchangeable.

3. Meteorological data were taken as an average over 15 minutes from the Ashton Coal weather station (Refer to Section 5.1). VTG assumes the temperature sensors on the two weather stations are in proper working order and calibrated to manufacturers requirements.

4. IA = inaudible.

5. N/A = not applicable.

5.2 N2 - Camberwell Village (west)

Ashton Coal operations were inaudible during the entire measurement. Typically, when a particular source is not audible above local ambient noise levels, the likely contribution of that source is at least 10 dB below the measured background (L_{A90}) level. Given this and the measured background noise level of 36 dB L_{A90} , the Ashton Coal $L_{Aeq,15 \text{ minute}}$ mine noise contribution was estimated to be $\leq 26 \text{ dB } L_{Aeq,15 \text{ minute}}$ and therefore below the relevant noise limit. Ashton Coal noise contributions complied with the DC and EPL noise limits. Other noise sources included other mines in the vicinity, insects, frogs, traffic on the New England Highway, trains, birds and nearby livestock. A graph of the total noise levels measured in each one-third octave frequency bands is shown in Figure 5.1.

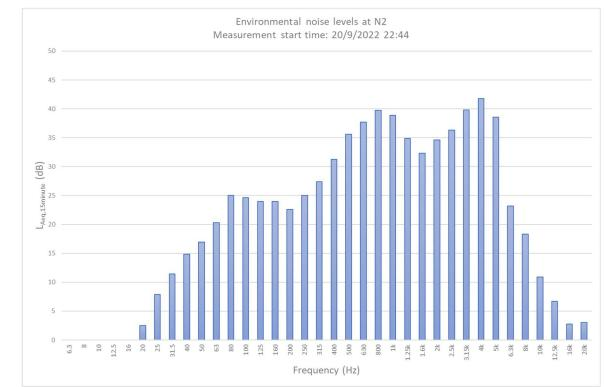


Figure 5.1 N2 total measured one-third octave band frequencies

Other mining operations in the vicinity were consistently audible during the operator-attended noise survey at monitoring location N2. The cumulative mining noise level was estimated to be 29 dB $L_{Aeq,night}$ (ie Other mine noise of 32 dB $L_{Aeq,15 minute}$ less 3 dB as per NPfI methodology) which is below the relevant 40 dB $L_{Aeq,night}$ criterion.

5.3 N3 - Camberwell Village (north-east)

Ashton Coal operations were inaudible during the entire measurement. Typically, when a particular source is not audible above local ambient noise levels, the likely contribution of that source is at least 10 dB below the measured background (L_{A90}) level. Given this and the measured background noise level of 36 dB L_{A90} , the Ashton Coal $L_{Aeq,15 \text{ minute}}$ mine noise contribution was estimated to be $\leq 26 \text{ dB} L_{Aeq,15 \text{ minute}}$ and therefore below the relevant noise limit. Ashton Coal noise contributions complied with the DC and EPL noise limits.

Other noise sources included other mines in the vicinity, insects, frogs, traffic on the New England Highway and noise from residences. A graph of the total noise levels measured in the one-third octave frequency bands is shown in Figure 5.2.

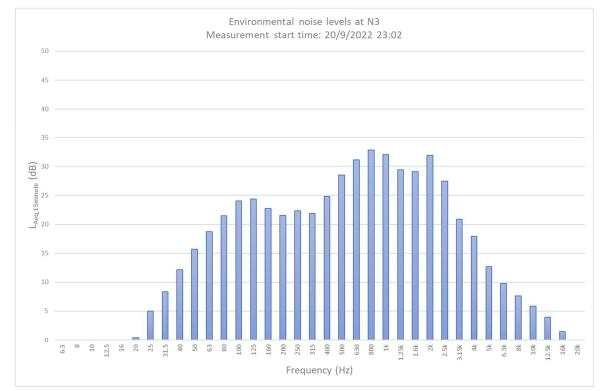


Figure 5.2 N3 total measured one-third octave band frequencies

Other mining operations in the vicinity were consistently audible during the operator-attended noise survey at monitoring location N3. The cumulative mining noise level was estimated to be 37 dB $L_{Aeq,night}$ (ie Other mine noise of 32 dB $L_{Aeq,15 minute}$ less 3 dB as per NPfI methodology) which is below the relevant 40 dB $L_{Aeq,night}$ criterion.

5.4 N4 - South of New England Highway

Ashton Coal operations were inaudible during the entire measurement. Typically, when a particular source is not audible above local ambient noise levels, the likely contribution of that source is at least 10 dB below the measured background (L_{A90}) level. Given this and the measured background noise level of 34 dB L_{A90} , the Ashton Coal $L_{Aeq,15 \text{ minute}}$ mine noise contribution was estimated to be $\leq 24 \text{ dB} L_{Aeq,15 \text{ minute}}$ and therefore below the relevant noise limit. Ashton Coal noise contributions complied with the DC and EPL noise limits.

Other noise sources included insects and frogs, other mines in the vicinity, traffic on the New England Highway, trains on the main line and noise from livestock. A graph of the total noise levels measured in one-third octave frequency bands is shown below in Figure 5.3.

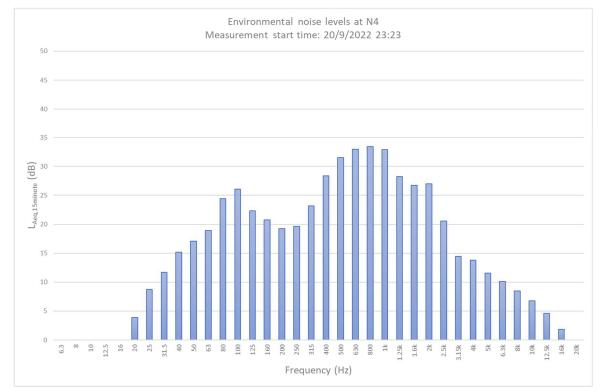


Figure 5.3 N4 total measured one-third octave band frequencies

Other mining operations in the vicinity were frequently audible during the operator-attended noise survey at monitoring location N4. The cumulative mining noise level was estimated to be 29 dB $L_{Aeq,night}$ (ie Other mine noise of 32 dB $L_{Aeq,15 minute}$ less 3 dB as per NPfI methodology). which is below the relevant 40 dB $L_{Aeq,night}$ criterion.

6 Conclusion

EMM has completed a review of mine noise from Ashton Coal within the surrounding community based on attended measurements conducted on 20 September 2022.

The applicability of noise limits was assessed with reference to Ashton Coal's two meteorological stations (M1 and M2) located to the east of the site. Noise limits were found to be applicable during all three measurements.

The assessment of noise from site included consideration of modifying factors for noise characteristics, where relevant, and in accordance with the DC and EPL.

Both Ashton Coal noise and cumulative mine noise were below (satisfied) the relevant noise limits at all monitoring locations during this round of monitoring.

References

Ashton Coal Noise Management Plan, 2017. NSW Department of Planning, Industry and Environment, Development Consent DA309-11-2001-I, 2016. NSW Environment Protection Authority, Environment Protection License 11879. NSW Environment Protection Authority, Industrial Noise Policy, 2000. NSW Environment Protection Authority, Industrial Noise Policy Application notes, 2017. NSW Environment Protection Authority, Noise Policy for Industry, 2017.

Appendix A Project approval extract



APPENDIX 6 ALTERNATE NOISE CONDITIONS

NOISE

Application

1. Conditions 2 to 3 below have effect during times when open cut mining operations are not being undertaken at the Ashton Mine Complex, in the opinion of the Planning Secretary.

Noise Criteria

2. Except for the noise-affected land in Table 1 of Schedule 3, the Applicant must ensure that the noise generated by the development does not exceed the criteria in Table 1 at any residence on privately-owned land or on more than 25 per cent of any privately-owned land.

Table	1.	Noise Criteria dB(A)	
rabic	1.		

Receiver	Receiver	Day	Evening	Night	Night
No.		(L _{Aeq (15min)})	(L _{Aeq (15min}))	(L _{Aeq (15min)})	(L _{A1 (1 min)})
-	All privately-owned land	38	38	36	46

Noise generated by the development is to be measured in accordance with the relevant requirements of the *NSW Industrial Noise Policy*. Appendix 8 sets out the requirements for evaluating compliance with these criteria.

However, these noise criteria do not apply if the Applicant has an agreement with the relevant owner/s of the residence/land to generate higher noise levels, and the Applicant has advised the Department in writing of the terms of this agreement.

Additional Noise Mitigation Measures

3. Upon receiving a written request from the owner of any residence on any privately-owned land where subsequent operational noise monitoring shows the noise generated by the development exceeds the noise limits in Table 2, the Applicant must implement additional reasonable and feasible noise mitigation measures (such as double glazing, insulation, and/or air conditioning) at the residence in consultation with the owner.

If within 3 months of receiving this request from the landowner, the Applicant and the landowner cannot agree on the measures to be implemented, or there is a dispute about the implementation of these measures, then either party may refer the matter to the Planning Secretary for resolution.

Table 2: Additional Noise Mitigation Criteria dB(A) LAeg (15min)

Receiver	Receiver	Day	Evening	Night
No.		(L _{Aeq (15min)})	(L _{Aeq (15min)})	(L _{Aeq (15min)})
-	All privately-owned land	38	38	38

Notes:

- Noise generated by the development is to be measured in accordance with the relevant requirements of the NSW Industrial Noise Policy. Appendix 8 sets out the requirements for evaluating compliance with these criteria.
- For this condition to apply, the exceedance of the criteria must be systemic.

APPENDIX 8

NOISE COMPLIANCE ASSESSMENT

Compliance Monitoring

- 1. Attended monitoring is to be used to evaluate compliance with the relevant conditions of this approval.
- 2. Data collected for the purposes of determining compliance with the relevant conditions of this approval is to be excluded under the following meteorological conditions:
 - a) during periods of rain or hail;
 - b) average wind speed at microphone height exceeds 5 m/s;
 - c) wind speeds greater than 3 m/s measures at 10 m above ground level; and
 - d) temperature inversion conditions greater than 3°C/100m.
- Unless otherwise agreed with the Planning Secretary, this monitoring is to be carried out in accordance with the relevant requirements relating for reviewing performance set out in the NSW Industrial Noise Policy (as amended from time to time), in particular the requirements relating to:

 a) monitoring locations for the collection of representative noise data;
 - b) equipment used to collect noise data, and conformity with Australian Standards relevant to such equipment; and
 - c) modifications to noise data collected, including for the exclusion of extraneous noise and/or penalties for modifying factors apart from adjustments for duration.
- 4. To the extent that there is any inconsistency between the Industrial Noise Policy and the requirements set out in this Appendix, the Appendix prevails to the extent of the inconsistency.

Determination of Meteorological Conditions

5. Except for wind speed at microphone height, the data to be used for determining meteorological conditions must be that recorded by the meteorological station located in the vicinity of the site (as required by condition 18 of Schedule 3).

Appendix B EPL extract



Environment Protection Licence

Licence - 11879



L3 Waste

- L3.1 The licensee must not cause, permit or allow any waste to be received at the premises unless specified in this licence.
- L3.2 The Licensee must not dispose of waste on the premises unless authorised by a condition of this Licence.

L4 Noise limits

L4.1 Noise from the premises must not exceed the noise limits specified in the table below.

Residences referenced in this table are from the consent DA 309-11-2001-i and summarised in the EPA reference DOC19/761196.

Location	Day LAeq(15 minute)	Evening LAeq(15 minute)	Night LAeq(15 minute)	Night LAeq(1 minute)
EPA Point 13	38	38	36	46
EPA Point 14	38	38	36	46
EPA Point 15	38	38	36	46
All other privately owned residences	38	38	36	46

L4.2 For the purpose of Condition L4.1:

a) Day is defined as the period from 7am to 6pm Monday to Saturday and 8am to 6pm Sundays and Public Holidays,

b) Evening is defined as the period from 6pm to 10pm, and

c) Night is defined as the period from 10pm to 7am Monday to Saturday and 10pm to 8am Sundays and Public Holidays

- L4.3 The noise emission limits identified in condition L4.1 apply under the following meteorological conditions:
 - a) wind speeds up to 3m/s at 10m above ground level; and
 - b) temperature inversion conditions up to 3 degrees C/100m.

L4.4 For the purposes of condition L4.1:

a) Data recorded by the closest and most representative meteorological station installed on the premises at EPA Identification Point 12 must be used to determine meteorological conditions; and

b) Temperature inversion conditions (stability category) are to be determined by the methods referred to

in Fact Sheet D of the Noise Policy for Industry (2017) using EPA Identification Points 12 and 32.

4 Operating Conditions

Appendix C Calibration certificates



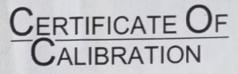
			ALIBRATION		
			TIFICATE NO: C308		
		TED: S	ound Level Calibra	tor	
Manufact		Svantek		00211	
		SV-36	Serial No: onsulting	86311	
0			, 20 Chandos St		
	5	St Leona	ards NSW 2065		
Tests Perfor			d Output Pressure le		Distortion
Comm			ails overleaf. All Test		TUDAN
Parameter	Pre- Adi	Adj Y/N	Output:	Frequency (Hz)	THD&N (%)
Level1:	NA	T/N N	(dB re 20 μPa) 94.05 dB	999.99 Hz	1.00 %
Level2:	NA	N	114.05 dB	999.99 Hz	1.00 %
	rtainty		±0.11 dB	±0.05%	±0.20 %
Uncertainty (at		k=2			
CONDITION OF Ambient Pre		1002 6	Pa±1hPa D	ate of Receipt :	20/10/2021
Tempera				are or receipter .	20/10/2021
Relative Hum			±5%	Date of Issue :	20/10/2021
Acu-Vib Proced			Calibrators) hod: AS IEC 60942 -	2017 hM	νΩΛ
Proced CHECKED BY Results of the te	Accre sts, calibrat e equipmen	Fest Meth		Jack Jack 25 - Calibration is document are tracea ian National Measurem	
Proced CHECKED BY Results of the te through reference This report	Accre sts, calibrat e equipmen other t t applies on quoted are	edited for co tion and/or r at that has be NATA accre ly to the iter calculated i	hod: AS IEC 60942 - AUTHORISED SIGNATURE: measurements included in th een calibrated by the Austral	Jack 5 - Calibration is document are tracea ian National Measurem ting traceability. may not be reproduced ods of the ISO Guide to	ble to SI units ent Institute or I in part. the Uncertainty
Proced CHECKED BY Results of the te through reference This report	Accre sts, calibrat e equipmen other t t applies on quoted are	edited for co tion and/or r at that has be NATA accre ly to the iter calculated i	hod: AS IEC 60942 - AUTHORISED SIGNATURE: measurements included in the een calibrated by the Austral dited laboratories demonstra m identified in the report and in accordance with the method	Jack 5 - Calibration is document are tracea ian National Measurem ting traceability. may not be reproduced ods of the ISO Guide to	ble to SI units ent Institute or I in part. the Uncertainty
Proced CHECKED BY Results of the te through reference This report The uncertainties of Measuremen	Accre sts, calibrat e equipmen other t t applies on quoted are	Fest Meth edited for co tion and/or r at that has b NATA accre hy to the iter calculated i ed at a cove	hod: AS IEC 60942 - AUTHORISED SIGNATURE: measurements included in th een calibrated by the Austral dited laboratories demonstra m identified in the report and in accordance with the methor rage factor of 2 with a confid	Jack 25 - Calibration is document are tracea ian National Measurem ting traceability. may not be reproduced ods of the ISO Guide to ence interval of approxi	ble to SI units ient Institute or I in part. the Uncertainty mately 95%.
Proced CHECKED BY Results of the te through reference This report The uncertainties of Measuremen	Accre sts, calibrat e equipment other h t applies on quoted are at and quote	edited for co tion and/or n it that has be NATA accre hy to the iter calculated i ed at a cove	AUTHORISED SIGNATURE: measurements included in th een calibrated by the Austral dited laboratories demonstra m identified in the report and in accordance with the methor rage factor of 2 with a confid	Jack 5 - Calibration is document are tracea ian National Measurem ting traceability. may not be reproduced ods of the ISO Guide to ence interval of approxi	ble to SI units ent Institute or I in part. the Uncertainty mately 95%.
Proced CHECKED BY Results of the te through reference This report The uncertainties of Measuremen	Accre sts, calibral e equipmen other N t applies on quoted are tt and quote	edited for co tion and/or n it that has be NATA accre hy to the iter calculated i ed at a cove	hod: AS IEC 60942 - AUTHORISED SIGNATURE: measurements included in th een calibrated by the Austral dited laboratories demonstra m identified in the report and in accordance with the methor rage factor of 2 with a confid	Jack 5 - Calibration is document are tracea ian National Measurem ting traceability. may not be reproduced ods of the ISO Guide to ence interval of approxi	ble to SI units ent Institute or I in part. the Uncertainty mately 95%.
Proced CHECKED BY Results of the let through reference This report The uncertainties of Measuremen	Accre sts, calibrat e equipmen other h applies on quoted are at and quote	edited for continue and/or nation and/or nation and/or nation and/or nation and/or nation and/or national and and a second	AUTHORISED SIGNATURE: measurements included in th een calibrated by the Austral dited laboratories demonstra m identified in the report and in accordance with the methor rage factor of 2 with a confid	Jack 25 - Calibration is document are tracea ian National Measurem ting traceability. may not be reproduced ods of the ISO Guide to ence interval of approxi Pectronic RENTALS REPAI	ble to SI units ent Institute or I in part. the Uncertainty mately 95%.
Proced CHECKED BY Results of the let through reference This report The uncertainties of Measuremen	Accre sts, calibrat e equipment other h t applies on quoted are at and quote	edited for co tion and/or n that has b NATA accre ly to the iter calculated i ed at a cove	AUTHORISED SIGNATURE: mpliance with ISO/IEC 1702 measurements included in th een calibrated by the Austral dited laboratories demonstra m identified in the report and in accordance with the methor rage factor of 2 with a confid March Control Confidence BRATIONS SALES and Office & Calibration Laboo 14, 22 Hudion Ave. Castle Hill NST (2) 9660 813	Jack 5 - Calibration is document are traceal ian National Measurem ting traceability. may not be reproduced ods of the ISO Guide to ence interval of approxi ecctronic RENTALS REPAI	ble to SI units ent Institute or I in part. the Uncertainty mately 95%.
Proced CHECKED BY Results of the let through reference This report The uncertainties of Measuremen	Accre sts, calibrat e equipment other h t applies on quoted are at and quote	edited for co tion and/or n that has b NATA accre ly to the iter calculated i ed at a cove	hod: AS IEC 60942 - AUTHORISED SIGNATURE: mpliance with ISO/IEC 1702 measurements included in th een calibrated by the Austral dited laboratories demonstra m identified in the report and in accordance with the methor rage factor of 2 with a confid Marcona autor CU-VIDEE BRATIONS SALES ad Office & Calibration Laboo 14, 22 Hudion Ave. Castle Hill NS' (02) 9680 8133 www.acu-vib.com au ge 1 of 2 Calibration Certificate	Jack 5 - Calibration is document are traceal ian National Measurem ting traceability. may not be reproduced ods of the ISO Guide to ence interval of approxi ecctronic RENTALS REPAI	ble to SI units ent Institute or I in part. the Uncertainty mately 95%.
Proced CHECKED BY Results of the le through reference This report The uncertainties of Measuremen	Accre sts, calibrat e equipment other h t applies on quoted are at and quote	edited for co tion and/or n that has b NATA accre ly to the iter calculated i ed at a cove	hod: AS IEC 60942 - AUTHORISED SIGNATURE: mpliance with ISO/IEC 1702 measurements included in th een calibrated by the Austral dited laboratories demonstra m identified in the report and in accordance with the methor rage factor of 2 with a confid Marcona autor CU-VIDEE BRATIONS SALES ad Office & Calibration Laboo 14, 22 Hudion Ave. Castle Hill NS' (02) 9680 8133 www.acu-vib.com au ge 1 of 2 Calibration Certificate	Jack 5 - Calibration is document are traceal ian National Measurem ting traceability. may not be reproduced ods of the ISO Guide to ence interval of approxi ecctronic RENTALS REPAI	ble to SI units ent Institute or I in part. the Uncertainty mately 95%.
Proced CHECKED BY Results of the le through reference This report The uncertainties of Measuremen	Accre sts, calibrat e equipment other h t applies on quoted are at and quote	edited for co tion and/or n that has b NATA accre ly to the iter calculated i ed at a cove	hod: AS IEC 60942 - AUTHORISED SIGNATURE: mpliance with ISO/IEC 1702 measurements included in th een calibrated by the Austral dited laboratories demonstra m identified in the report and in accordance with the methor rage factor of 2 with a confid Marcona autor CU-VIDEE BRATIONS SALES ad Office & Calibration Laboo 14, 22 Hudion Ave. Castle Hill NS' (02) 9680 8133 www.acu-vib.com au ge 1 of 2 Calibration Certificate	Jack 5 - Calibration is document are traceal ian National Measurem ting traceability. may not be reproduced ods of the ISO Guide to ence interval of approxi ecctronic RENTALS REPAI	ble to SI units ent Institute or I in part. the Uncertainty mately 95%.
Proced CHECKED BY Results of the le through reference This report The uncertainties of Measuremen	Accre sts, calibrat e equipment other h t applies on quoted are at and quote	edited for co tion and/or n that has b NATA accre ly to the iter calculated i ed at a cove	hod: AS IEC 60942 - AUTHORISED SIGNATURE: mpliance with ISO/IEC 1702 measurements included in th een calibrated by the Austral dited laboratories demonstra m identified in the report and in accordance with the methor rage factor of 2 with a confid Marcona autor CU-VIDEE BRATIONS SALES ad Office & Calibration Laboo 14, 22 Hudion Ave. Castle Hill NS' (02) 9680 8133 www.acu-vib.com au ge 1 of 2 Calibration Certificate	Jack 5 - Calibration is document are traceal ian National Measurem ting traceability. may not be reproduced ods of the ISO Guide to ence interval of approxi ecctronic RENTALS REPAI	ble to SI units ent Institute or I in part. the Uncertainty mately 95%.

1/18

\//

N//

1



CERTIFICATE NO: SLM31670

EQUIPMENT TESTED: Sound Level Meter

Manufacturer: B&K Type No: 2250 Mic. Type: 4189 Pre-Amp. Type: ZC0032

Serial No: 2759405 Serial No: 2983733 Serial No: 22666

Filter Type: 1/3 Octave

Owner: EMM Consulting Level 3, 175 Scott Street Newcastle, NSW 2300

Tests Performed: IEC 61672-3:2013 & IEC 61260-3:2016

Comments: All Test passed for Class 1. (See overleaf for details) **CONDITIONS OF TEST:**

Ambient Pressure Temperature **Relative Humidity**

992 hPa ±1 hPa 26 °C ±1° C 48 % ±5%

Date of Receipt : 02/02/2022 Date of Calibration: 02/02/2022 Date of Issue : 03/02/2022

Test No: F031671

Acu-Vib Test Procedure: AVP10 (SLM) & AVP06 (Filters) **CHECKED BY:**

AUTHORISED SIGNATURE:

Jack Kielt

Accredited for compliance with ISO/IEC 17025 - Calibration

Results of the tests, calibration and/or measurements included in this document are traceable to SI units through reference equipment that has been calibrated by the Australian National Measurement Institute or other NATA accredited laboratories demonstrating traceability.

This report applies only to the item identified in the report and may not be reproduced in part. The uncertainties quoted are calculated in accordance with the methods of the ISO Guide to the Uncertainty of Measurement and quoted at a coverage factor of 2 with a confidence interval of approximately 95%.



REDITATION Accredited Lab No. 9262 Acoustic and Vibration

Measurements

Acu-Vib Electronics CALIBRATIONS SALES RENTALS REPAIRS

Head Office & Calibration Laboratory Unit 14, 22 Hudson Ave. Castle Hill NSW 2154 (02) 9680 8133 www.acu-vib.com.au

Page 1 of 2 Calibration Certificate AVCERT10.14 Rev.2.0 14/04/2021

Australia

SYDNEY Ground floor 20 Chandos Street St Leonards NSW 2065 T 02 9493 9500

NEWCASTLE Level 3 175 Scott Street Newcastle NSW 2300 T 02 4907 4800

BRISBANE Level 1 87 Wickham Terrace Spring Hill QLD 4000 T 07 3648 1200

CANBERRA Level 2 Suite 2.04 15 London Circuit Canberra City ACT 2601 ADELAIDE Level 4 74 Pirie Street Adelaide SA 5000 T 08 8232 2253

MELBOURNE Suite 8.03 Level 8 454 Collins Street Melbourne VIC 3000 T 03 9993 1900

PERTH Suite 9.02 Level 9 109 St Georges Terrace Perth WA 6000

Canada

TORONTO 2345 Younge Street Suite 300 Toronto ON M4P 2E5

VANCOUVER 60 W 6th Ave Suite 200 Vancouver BC V5Y 1K1



linkedin.com/company/emm-consulting-pty-limited



emmconsulting.com.au